QUARTERLY REPORT

31 July 2024



QUARTERLY ACTIVITIES REPORT

QUARTER ENDED 30 JUNE 2024

Iceni Gold Limited (ASX: **ICL**) (**Iceni** or the **Company**) is pleased to provide the following summary of its activities for the three months ended 30 June 2024.



Quarter Highlights

- Field activities at the Christmas Gift prospect in the Everleigh Well area exposed multiple spectacular gold bearing quartz veinlets within a narrow, sheared basalt-interflow sediment contact exposed in a shallow sample trench.
- Gold collected by prospectors from a crushed bulk sample of **ore bearing rock**, **including the quartz veinlets** from the sample trench, produced a **9.5oz gold doré bar**.
- Previous high-grade rock chip assay results returned from the outcropping gold bearing veinlets included: 18,207g/t Au, 18,179g/t Au, 16,776g/t Au, 16,659g/t Au, 14,780g/t Au
- Excavation of multiple shallow surface sample pits along the trend exposed and extended the shear structure over an approximately 50m strike length that is open.
- Additional high-grade rock chip assay results returned from the newly exposed sample trench include: 158.00g/t Au, 93.50g/t Au and 43.20g/t Au.
- A maiden multi-hole diamond drill program commenced during the June Quarter to **test the strike extent of the gold bearing structure** over 50m and evaluate the potential for parallel hanging and foot wall structures to the Christmas Gift shear.
- Iceni raised \$1.7 million (before costs) in a share placement and received \$1.8 million from the sale of surplus assets for a total cash injection of \$3.5 million.







Figure 1 Gold* bearing quartz specimen vein sample collected from the sample trench over the Christmas Gift shear (ASX 6 June 2024).

*Visual estimates of mineral abundance should never be considered a proxy or substitute for laboratory analyses where concentrations or grades are the factor of principal economic interest. Visual estimates also potentially provide no information regarding impurities or deleterious physical properties relevant to valuations

Registered Address

Iceni Gold Limited Level 2 41-43 Ord Street West Perth WA 6005

ASX: **ICL** ACN: **639 626 949** t: +61 8 6458 4200 e: admin@icenigold.com.au w: icenigold.com.au

Corporate

Brian Rodan
Executive Chairman
Wade Johnson
Managing Director

Keith Murray Non-Executive Director James Pearse Non-Executive Director Sebastian Andre Company Secretary

Capital Structure

Shares: 272,761,052 Listed Options: 37,992,828



14 Mile Well Project

Iceni Gold Limited is a Perth based exploration company that operates the 14 Mile Well Gold Project situated in the Laverton Greenstone Belt, in Western Australia. The large wholly owned contiguous tenement package covers ~900km² located on the western side of Lake Carey, approximately midway between the plus million-ounce gold mining centres of Laverton and Leonora.

Project and Activities

Everleigh Well – Christmas Gift

Christmas Gift is located within the priority Everleigh Well Target area ("Everleigh") that is central to the 14 Mile Well Project. The Everleigh area forms part of the historic Redcastle gold mining centre, renowned for its prolific gold nugget finds, which was discovered in 1894. Everleigh also contains a number of historical prospecting pits, shafts and shallow workings in additional numerous alluvial gold workings distributed over a wide area. The largest historical workings in the Everleigh area are the Castlemaine Gold mine located to the south of Christmas Gift (Figure 2). Alluvial gold nuggets continue to be found in the area.

The Christmas Gift Prospect is located at one of the historical workings and where sampling by the Company during 2023 confirmed the presence of the narrow high-grade quartz veinlets with abundant visible gold (ASX release 8 June 2023). That initial work returned gold assays from this high-grade vein with a peak value of 18,207g/t Au (ASX release 8 June 2023), with the average of the duplicate assays being 16,900g/t Au (ASX release 16 June 2023).

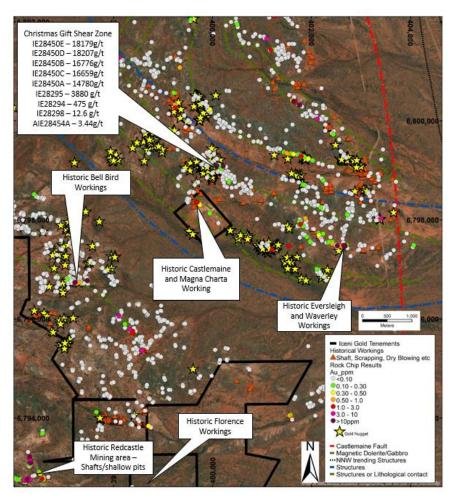


Figure 2: Map displaying the greater Everleigh Well target area, with historic mines and workings displayed. Gold rock chip assays from the Christmas Gift vein labeled (ASX release 16 June 2023) and **nugget occurrences** are presented.



Activities by the Company during the June Quarter to better expose the gold bearing lithological unit resulted in the discovery of further spectacular narrow quartz veinlets containing **visible gold** (Figure 1) that greatly enhanced the understanding of controls on the gold bearing structure.

This work initially involved the excavation of a small sampling trench (approximately 10m long by 1m deep) along the trend, which improved the visibility of the northwest trending Christmas Gift structure (Figure 7) which has an average width of between 0.8m and 1.0m, is bounded by massive basalt and dips approximately 55 degrees to the northeast.

The sample trench exposed a slightly weathered basalt unit that is strongly deformed (sheared) and contains the narrow (<5cm) gold bearing quartz veinlets and selvages of the pyrite altered interflow sediment. This structure contains the newly (ASX release 8 May 2024) discovered quartz veinlets which have had **abundant gold observed** within them (Figures 1 & 2). The veinlets are conformable with the shear zone and are semi discontinuous along strike.



Figure 3 Selection of gold* bearing quartz vein samples collected from the sample trench over the Christmas Gift shear. (ASX release 8 May 2024)

*Visual estimates of mineral abundance should never be considered a proxy or substitute for laboratory analyses where concentrations or grades are the factor of principal economic interest. Visual estimates also potentially provide no information regarding impurities or deleterious physical properties relevant to valuations.

Sampling work completed by prospectors over the mineralised shear zone produced approximately **9.5 oz of gold** doré from **~101.3kg** of material collected from the sampling trench. This bulk sample comprised a selection of gold bearing quartz veinlets (**~1.3kg**) and a mixture of sheared basalt and altered interflow sediments (**~100kg**) that contain thin quartz gold veinlets. This bulk sample is considered a good representation of the grade of the structure.

The material was collected from along the 10m sample trench and is an estimation* (~2,912.4g/t) of the potential grade of the mineralisation. The ore bearing material from the shear zone was crushed, dollied and panned to recover gold to produce the ~9.5oz gold doré bar (Figure 4).

Further exploration work by the Company consisted of extending the original sample pit previously exposed (ASX release 8 June 2024) and excavation of five shallow sample pits (costeans) along strike to expose the Christmas Gift shear beneath the shallow (0.5m) cover.

This work has demonstrated the shear now extends to approximately 50m along strike and is open. In addition, the shear structure maintains a consistent 1m true width, which trends approximately northwest and dips 55 degrees to the northeast (Figures 5, 6 & 7).





Figure 4 ~9.5oz gold doré bar* poured by the prospectors, produced from 101.3kg of Christmas Gift ore samples with a calculated grade of **2,912.4g/t****(ASX release 8 May 2024)

The original trench (ASX release 8 May 2024) was also extended to the south, toward and adjacent to the historical shaft. This work further exposed the gold bearing lithological unit (shear) and exposed additional **spectacular narrow quartz veinlets containing visible gold** (Figures 1 & 3) that has provided additional important geological information to the characteristics of the gold bearing structure. The Christmas Gift shear is interpreted to be a sheared interflow sediment-basalt contact bounded by massive basalt.

The combination of the previous work and fieldwork during the June Quarter by the Company has now confirmed the Christmas Gift shear has a strike length of at least 50m, is open, maintains a width of approximately 1m and has further enhanced the prospectivity of the target.

Results from multiple rock chip samples collected from the sample pits to test the different lithologies, including the quartz veinlets within the main Christmas Gift shear zone and the surrounding massive basalt host, support the high-grade character of the structure. Significant high-grade gold results (Table 1) include 158g/t Au and 93.5g/t Au returned from rock samples (including quartz veining collected from the shear).

Table 1. Significant (>0.2g/t) rock chip sample results collected from the Christmas Gift Shear zone (ASX 6 June 2024).

Sample ID	Easting	Northing	Au (g/t)	Lithology
IE33508	400,087mE	6,799,089mN	158.00	Mineralised Shear zone
IE33512	400,087mE	6,799,089mN	93.50	Quartz Sulphide Vein
IE33513	400,086mE	6,799,090mN	43.20	Basalt
IE33502	400,087mE	6,799,084mN	3.29	Mineralised Shear zone
IE33507	400,085mE	6,799,088mN	1.69	Mineralised Shear zone
IE33503	400,086mE	6,799,086mN	1.23	Mineralised Shear zone
IE33506	400,085mE	6,799,087mN	0.50	Mineralised Shear zone
IE33534	400,086mE	6,799,087mN	0.27	Mineralised Shear zone
IE33501	400,086mE	6,799,084mN	0.23	Mineralised Shear zone
IE33524	400,087mE	6,799,091mN	0.20	Basalt
IE33510	400,086	6,799,088mN	0.20	Mineralised Shear zone

^{*}Visual estimates of mineral abundance should never be considered a proxy or substitute for laboratory analyses where concentrations or grades are the factor of principal economic interest. Visual estimates also potentially provide no information regarding impurities or deleterious physical properties relevant to valuations.

^{**} Calculated by 295.03grams of gold doré extracted from 101.3kg of ore samples.



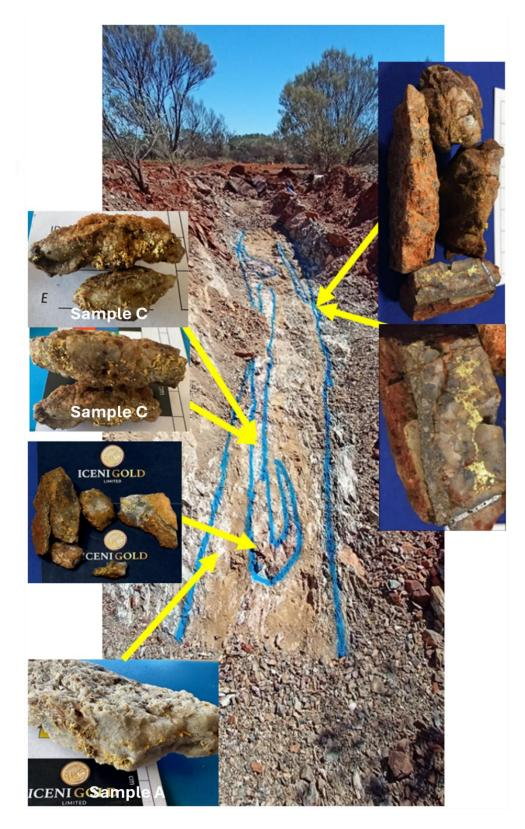


Figure 5: Previously reported sample pit that highlighted the visibility of the Christmas Gift structure, which contains the quartz gold* veinlets. Approximate location of gold recovered from the mineralised zone*; Left side photos are previously announced gold bearing veins (samples A & C), while right side photos are taken from ASX release of 8 June 2023 (results previously announced). Photo looking northwest (bearing 310 degrees) along the strike of the structure (ASX release 8 May 2024).

^{*}Visual estimates of mineral abundance should never be considered a proxy or substitute for laboratory analyses where concentrations or grades are the factor of principal economic interest. Visual estimates also potentially provide no information regarding impurities or deleterious physical properties relevant to valuations.






Figure 6: Photo of exposed geology within expanded sample pit looking north (310 degrees) with historic shaft in foreground. Iceni Gold senior geologist and prospector inspecting and collecting gold bearing quartz stringers. Approximate location of significant rock chip sample results and gold bearing quartz veinlets collected during the Quarter are shown (ASX release 6 June 2024).



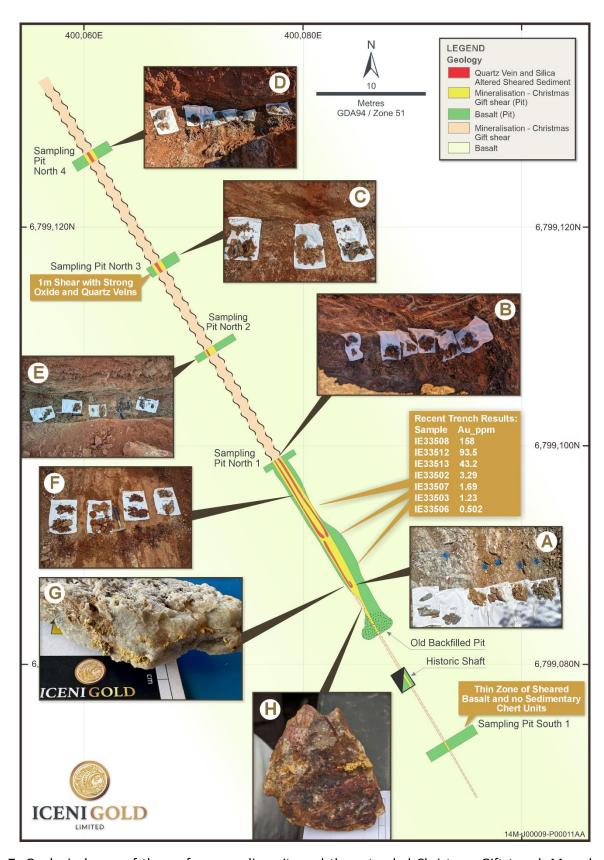


Figure 7: Geological map of the surface sampling pits and the extended Christmas Gift trend. Map shows the recently returned significant rock chip sample assays and other rock chip sample sites, as well as gold specimen discoveries (ASX release 6 June 2024). Image H is a newly (ASX 6 June 2024) discovered gold bearing veinlet, while image G was previously announced (ASX 8 May 2024)



The 5-hole maiden diamond drill program commenced on 19 June to evaluate the Christmas Gift structure over 50m of strike and also test the **potential for parallel gold bearing structures** within the hanging wall and footwall basalt by extending the holes deeper into the footwall basalt (ASX release 30 July 2024).

The initial program has been completed with four holes (FMDD0053, 0054, 0055, 0056) evaluating the structure on three 25m spaced sections over 50m of strike and to a vertical depth of approximately 25m. Holes FMDD0053 and 0054 were drilled on the baseline or 0N section and subsequent holes drilled on sections 25m to the north.

Each hole intersected fresh basalt from surface, for the entire downhole length, with narrow (<1m) interflow sediment units. The interflow units represent the down dip projection of the structure, with thin quartz veinlets observed in two holes at the contact position. Assay results are pending for all holes.

The final hole of the program, FMDD0052, was originally designed as a deep (~1000m) diamond hole to test a **conceptual buried granite target** based on geophysical modelling (ASX releases 27 February & 13 May 2024). The granite model was thought to be a **major control or influence on gold mineralisation** in the Everleigh area.

Angled hole FMDD0052 was collared 50m to the east of FMDD0053, also on the baseline section. The aim of the hole was to evaluate the depth extension of the Christmas Gift Structure, explore for **parallel footwall positions** and be drilled in stages to test the granite model (ASX release 30 July 2024).

The hole was terminated at 592m after **intersecting a basaltic sequence** from surface to 486m downhole, then a thick volcano sedimentary sequence to end of hole (EOH). This unexpected sedimentary sequence (ASX Release 30 July 2024) with its limits yet to be defined, consists of alternating units of **polymictic conglomerate**, shale, sandstone and a breccia. No granite or felsic intrusive was intersected but they may occur at a greater depth.

Initial interpretation by the Company considers the clastic sedimentary rocks intersected in FMDD0052 to belong to the underlying Welcome Well Formation (WWF) but pending further geological and geochemical investigation. The recognition of this new clastic sedimentary sequence is a very **important development** for the 14 Mile Well project with the opportunity to revise the geological framework to provide new gold targets in addition to the potential for VHMS base metal mineralisation (ASX release 30 July 2024).

The drill core from FMDD0052 has been processed on site and sent to Kalgoorlie for final sampling and sample submission. **Gold and multi-element assay results are expected in August.**

Goose Well

The Goose Well prospect is located on the westernmost extent of the 14 Mile Well project and is considered a **high priority gold target** in the portfolio, based on geological character, rock chip sample results and historical gold workings.

The target is centred over a **quartz syenite intrusion** which has contact metamorphosed surrounding rocks forming a magnetite rich halo that is clearly evident in the aeromagnetic imagery (ASX release 13 May 2024). **High-grade gold (+10g/t Au)** rock chips have been returned from the old gold workings, known as the Lacco shaft and outcrops of the lode along strike (ASX release 30 July 2024).

Subsequent to the end of the Quarter a single angled diamond drillhole FMDD0057 targeting the down dip extent of the **north dipping quartz sulphide lode** and lamprophyre dyke observed in the Lacco shaft was completed, with a final depth of 200.4m. The hole was collared approximately 100m north of the Lacco shaft and intersected several zones of quartz stockworked altered syenite, multiple lamprophyre dykes, a narrow (<1m) quartz lode prior to intersecting a sheared and altered basalt contact (ASX release 30 July 2024).

The drill core has been despatched to Kalgoorlie for sample processing, with assay results expected in August.



Exploration Outlook

The Company has a large contiguous landholding, known as the 14 Mile Well Project, considered **highly prospective for gold mineralisation** and central to the regional mining centres of Leonora and Laverton that **hosts a 50Moz gold endowment.** The CY2024 exploration field program commenced at the project during the June Quarter and involved the campaign of diamond drilling at Christmas Gift and Goose Well that is now complete with assay results pending.

Planning and preparation are well underway for the commencement of the next campaign of drilling to evaluate a portfolio of **high priority targets** as outlined in the Company presentation dated 13 May 2024.

Statutory approvals have been received and necessary drill site preparation has been completed at **three priority targets** in the 14 Mile Well project, being the **Guyer Well** Trend, **Crossroads** and **Deep Well**. A drilling contractor has been secured, with aircore (AC) drilling expected to commence in mid-August. This program will be the commencement of an ongoing rolling campaign of aircore drilling to be carried out on the project over the remainder of CY2024, evaluating generative targets outlined by the Company.

AC drilling is a very effective **low-cost exploration** drilling technique that can cover large areas quickly to obtain geochemical and geological information, particularly in areas of shallow transported cover, a method well suited to provide an initial test of the targets.

Tenement Status

The Company confirms that all its tenements remain in good standing, as at the end of the June Quarter CY2024. During the quarter, the tenement set out in the table below was granted to the Company.

I	Tenement ID	Project	Applicant	Shares	Current Area	Area Unit	Grant Date	Expiry Date
	E39/2380	14 Mile Well	14 Mile Well	100	16	SB	20/05/2024	19/05/2024
			Gold Pty Ltd					

Details of the tenements and their locations are set out in Annexure A.



Corporate & Finance

Cash flows relating to the Quarter included ~\$839,000 spent on exploration expenditure, tenement costs, employees, contractors and administration costs, which are primarily associated with mineral exploration within the 14 Mile Well project. No expenditure was incurred on mining production or development activities during the quarter.

For the purposes of section 6 of the Appendix 5B, all payments made to related parties are for director fees and salaries, office rent, administration services and geological consulting services

The Company had a **closing cash balance of ~\$3.3million** as of 30 June 2024. During the Quarter the Company successfully raised **\$1.7m** before costs in a share placement to existing shareholders and new investors (ASX release 13 May 2024), in addition to receiving **\$1.8million** from the sale of surplus equipment.

Proceeds from the capital raising, in addition to proceeds from the sale of surplus assets, will fund ongoing exploration at the 14 Mile Well project.

Authorised by the board of Iceni Gold Limited.

Enquiries

For further information regarding Iceni Gold Limited please visit our website www.icenigold.com.au

For more information contact:	
Wade Johnson Managing Director Iceni Gold Limited	Brian Rodan Executive Chairman Iceni Gold Limited
admin@icenigold.com.au +61 8 6458 4200	



About Iceni Gold Limited

Iceni Gold Limited (Iceni or the Company) is an active gold exploration company that is exploring the 14 Mile Well Project in the Laverton Greenstone Belt of Western Australia. The project is situated midway between the gold mining townships of Leonora and Laverton and within 75kms of multiple high-capacity tonnage operating gold mills (Figure 8).

Iceni is focussed on multiple high priority target areas within the ~900km² 14 Mile Well tenement package. The large contiguous tenement package is located on the west side of Lake Carey and west of the plus 1-million-ounce gold deposits at Mount Morgan, Granny Smith, Sunrise Dam and Wallaby. The 14 Mile Well Project makes Iceni one of the largest land holders in the highly gold endowed Leonora Laverton district.

The majority of the tenements have never been subject to systematic geological investigation. Iceni is actively exploring the project using geophysics, metal detecting, surface sampling and drilling. Since May 2021 this foundation work has identified priority gold target areas at Everleigh, Goose Well, Crossroads and the 15km long Guyer trend.

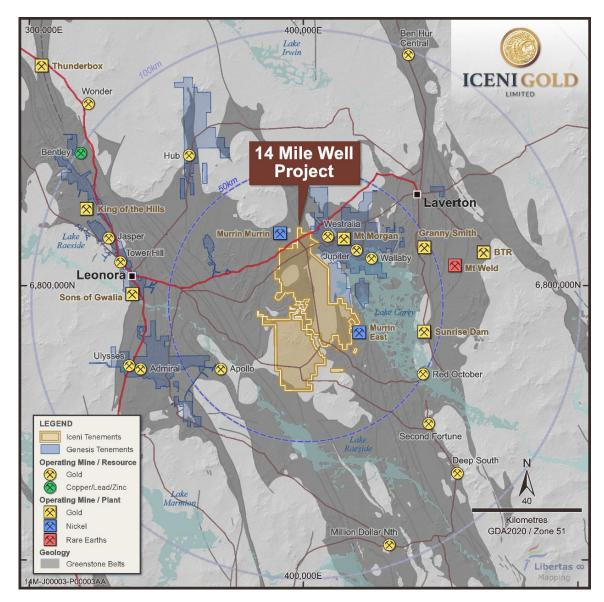


Figure 8: Map highlighting the location of the Iceni Gold 14 Mile Well Gold Project in the centre of the Leonora Laverton district of the Eastern Goldfields.



Significant Announcements

The Company released a number of significant ASX announcements during the June quarter:

- 19 June 2024 Diamond Drilling Underway at Christmas Gift
- 6 June 2024 Further Results Extend Christmas Gift Shear
- 13 May 2024 Company Update Presentation
- 8 May 2024 Christmas Gift Shear Gold Discovery updated announcement
- 8 May 2024 Spectacular Vein Gold Discovery Expands Christmas Gift Shear
- 30 April 2024 March 2024 Quarterly Activities/Appendix 5B Cash flow Report

Listing Rule 5.23

The information contained in this report relating to exploration results has been previously reported by the Company (Announcements). The Company confirms that it is not aware of any new information or data that would materially affects the information included in the Announcements.



Annexure A – Tenement Status

Applications

Tenement ID	Project	Applicant	Shares	Current Area	Area Unit1	Application Date
P39/6298	Guyer Well	Guyer Well Gold Pty Ltd	100	30	НА	22/11/2021
M39/1138	14 Mile Well	14 Mile Well Gold Pty Ltd	100	120	НА	14/10/2019
M39/1142	14 Mile Well	MCA Nominees Pty Ltd	100	10	НА	7/04/2020
M39/1143	14 Mile Well	MCA Nominees Pty Ltd	100	10	НА	7/04/2020
M39/1146	14 Mile Well	14 Mile Well Gold Pty Ltd	100	109	НА	25/08/2021
M39/1150	14 Mile Well	14 Mile Well Gold Pty Ltd	100	10	НА	28/01/2022
M39/1151	14 Mile Well	14 Mile Well Gold Pty Ltd	100	10	НА	28/01/2022
M39/1152	14 Mile Well	14 Mile Well Gold Pty Ltd	100	200	НА	28/01/2022
M39/1153	14 Mile Well	14 Mile Well Gold Pty Ltd	100	168	НА	28/01/2022
M39/1154	14 Mile Well	14 Mile Well Gold Pty Ltd	100	200	НА	28/01/2022
M39/1162	14 Mile Well	14 Mile Well Gold Pty Ltd	100	185	НА	14/07/2023
M39/1163	14 Mile Well	14 Mile Well Gold Pty Ltd	100	126	НА	19/07/2023
M39/1172	14 Mile Well	14 Mile Well Gold Pty Ltd	100	561	НА	01/05/2024
M39/1173	14 Mile Well	14 Mile Well Gold Pty Ltd	100	184	НА	28/06/2024
P39/6211	14 Mile Well	MCA Nominees Pty Ltd	100	70	НА	10/08/2020
P39/6302	14 Mile Well	14 Mile Well Gold Pty Ltd	100	58	НА	19/01/2022
E45/6936	Welcome Well	Iceni Gold Limited	100	100	НА	12/04/2024



Tenement ID	Project	Applicant	Shares	Current Area	Area Unit	Grant Date	Expiry Date
E39/1988	Guyer Well	Guyer Well	100	14	SB	16/02/2017	15/02/2027
		Gold Pty Ltd				-	
E39/1999	Guyer Well	Guyer Well	100	62	SB	4/07/2018	3/07/2028
		Gold Pty Ltd				/ /	Extension
E39/2070	Guyer Well	Guyer Well	100	11	SB	14/04/2020	13/04/2025
F20/2002	Consent Mall	Gold Pty Ltd	100	10	CD	23/01/2019	22/01/2029
E39/2093	Guyer Well	Guyer Well Gold Pty Ltd	100	10	SB	23/01/2019	Extension
E39/2252	Guyer Well	Guyer Well	100	38	SB	14/02/2023	13/02/2028
233/2232	Guyer Wen	Gold Pty Ltd	100	30	35	14/02/2023	13/02/2020
E39/2253	Guyer Well	Guyer Well	100	44	SB	25/01/2023	24/01/2028
•	,	Gold Pty Ltd					. ,
E39/2379	Guyer Well	Guyer Well	100	9	SB	15/03/2023	14/03/2029
		Gold Pty Ltd					
P39/5695	Guyer Well	Guyer Well	100	198	HA	14/03/2017	13/03/2025
		Gold Pty Ltd					
P39/5696	Guyer Well	Guyer Well	100	198	HA	14/03/2017	13/03/2025
P20/507	6 14/ !!	Gold Pty Ltd	100	100	1	4.4/02/2047	12/02/2025
P39/5697	Guyer Well	Guyer Well	100	198	HA	14/03/2017	13/03/2025
P39/5699	Guyer Well	Gold Pty Ltd Guyer Well	100	140	HA	14/03/2017	13/03/2025
P39/3099	Guyer Well	Gold Pty Ltd	100	140	ПА	14/05/2017	15/05/2025
P39/5762	Guyer Well	Guyer Well	100	200	НА	1/05/2017	30/04/2025
1 33/3/32	dayer wen	Gold Pty Ltd	100	200	""	1,03,201,	30,01,2023
P39/5764	Guyer Well	Guyer Well	100	199	НА	1/05/2017	30/04/2025
•	,	Gold Pty Ltd					
P39/5785	Guyer Well	Guyer Well	100	195	НА	22/01/2018	21/01/2026
		Gold Pty Ltd					
P39/5786	Guyer Well	Guyer Well	100	199	HA	22/01/2018	21/01/2026
		Gold Pty Ltd					
P39/5812	Guyer Well	Guyer Well	100	190	HA	14/08/2017	13/08/2025
D20/6440	Conservation 1	Gold Pty Ltd	100	100	110	F /0F /2020	4/05/2024
P39/6119	Guyer Well	Guyer Well Gold Pty Ltd	100	199	HA	5/05/2020	4/05/2024 Extension
P39/6124	Guyer Well	Guyer Well	100	200	НА	31/01/2020	30/01/2028
1 33/ 012 1	dayer wen	Gold Pty Ltd	100	200	""	31,01,2020	30,01,2020
P39/6125	Guyer Well	Guyer Well	100	114	НА	4/11/2019	3/11/2027
	,	Gold Pty Ltd					
P39/6261	Guyer Well	Guyer Well	100	151	HA	1/02/2022	31/01/2026
		Gold Pty Ltd					
P39/6262	Guyer Well	Guyer Well	100	192	HA	1/02/2022	31/01/2026
		Gold Pty Ltd					
P39/6297	Guyer Well	Guyer Well	100	1	HA	23/08/2022	22/08/2026
F20/2002	14 Mile Well	Gold Pty Ltd	100	11	SB	29/11/2018	28/11/2028
E39/2083	14 Mile Well	14 Mile Well Gold Pty Ltd	100	11	ЗВ	29/11/2018	28/11/2028
E39/2380	14 Mile Well	14 Mile Well	100	16	SB	20/05/2024	19/05/2029
		Gold Pty Ltd				25, 55, 2524	
E39/2395	14 Mile Well	14 Mile Well	100	1	SB	19/10/2023	18/10/2028
		Gold Pty Ltd			<u> </u>		
M39/1098	14 Mile Well	14 Mile Well	100	51	НА	1/10/2015	30/09/2036
		Gold Pty Ltd					
M39/1108	14 Mile Well	14 Mile Well	100	11	HA	6/07/2017	5/07/2038
500/5155		Gold Pty Ltd	1.00	100	 	10/0:/	1
P39/5192	14 Mile Well	14 Mile Well	100	120	HA	13/04/2012	N/A 2
D20/E100	14 Mile Well	Gold Pty Ltd	100	10	П	12/04/2012	N/A 2
P39/5198	14 Mile Well	14 Mile Well Gold Pty Ltd	100	10	HA	13/04/2012	N/A 2
	1	Gold I ty Ltu	1	1	1	1	



Tenement ID	Project	Applicant	Shares	Current Area	Area Unit	Grant Date	Expiry Date
P39/5199	14 Mile Well	14 Mile Well	100	10	HA	13/04/2012	N/A 2
		Gold Pty Ltd		100	1	0.5 /0.0 /0.0 1.0	
P39/5397	14 Mile Well	14 Mile Well Gold Pty Ltd	96	109	HA	26/08/2013	N/A 2
P39/5434	14 Mile Well	14 Mile Well	96	10	НА	29/01/2014	N/A 2
1 33/3434	14 Wille Well	Gold Pty Ltd	30	10		25/01/2014	N/A Z
P39/5435	14 Mile Well	14 Mile Well	96	10	НА	29/01/2014	N/A 2
		Gold Pty Ltd					
P39/5436	14 Mile Well	14 Mile Well	96	200	НА	29/01/2014	N/A 2
		Gold Pty Ltd					
P39/5437	14 Mile Well	14 Mile Well	96	168	HA	29/01/2014	N/A 2
D20/5420	4 4 5 4 1 1 1 1 1	Gold Pty Ltd	0.0	200	11.4	20/04/2044	11/4 2
P39/5438	14 Mile Well	14 Mile Well Gold Pty Ltd	96	200	HA	29/01/2014	N/A 2
P39/5543	14 Mile Well	14 Mile Well	96	126	HA	11/08/2015	N/A 2 –
139/3343	14 MILE AVEIL	Gold Pty Ltd	30	120	IIA	11/08/2013	N/A Z -
P39/5549	14 Mile Well	14 Mile Well	100	185	НА	7/09/2015	N/A 2 -
,		Gold Pty Ltd					
P39/5569	14 Mile Well	14 Mile Well	100	196	НА	4/05/2016	3/05/2024
		Gold Pty Ltd					
P39/5648	14 Mile Well	14 Mile Well	100	111	HA	1/02/2017	31/01/2025
		Gold Pty Ltd				44	
P39/5659	14 Mile Well	14 Mile Well	100	199	HA	1/03/2017	28/02/2025
D20/ECC0	1.4.8.4:134/-11	Gold Pty Ltd	100	166	110	1/02/2017	20/02/2025
P39/5660	14 Mile Well	14 Mile Well Gold Pty Ltd	100	166	HA	1/03/2017	28/02/2025
P39/5661	14 Mile Well	14 Mile Well	100	190	НА	1/03/2017	28/02/2025
. 33,3001	111viiie vveii	Gold Pty Ltd	100		""	2,03,201,	20,02,2023
P39/5662	14 Mile Well	14 Mile Well	100	190	НА	1/03/2017	28/02/2025
		Gold Pty Ltd					
P39/5663	14 Mile Well	14 Mile Well	100	200	НА	1/03/2017	28/02/2025
		Gold Pty Ltd					
P39/5664	14 Mile Well	14 Mile Well	100	159	HA	1/03/2017	28/02/2025
D20/F66F	4 4 5 4 1 1 1 1 1	Gold Pty Ltd	100	101	1	4 /02 /2047	20/02/2025
P39/5665	14 Mile Well	14 Mile Well	100	181	HA	1/03/2017	28/02/2025
P39/5666	14 Mile Well	Gold Pty Ltd 14 Mile Well	100	149	HA	1/03/2017	28/02/2025
1 33/3000	14 Wille Well	Gold Pty Ltd	100	143	l IIA	1/03/2017	20/02/2023
P39/5667	14 Mile Well	14 Mile Well	100	184	НА	1/03/2017	28/02/2025
,		Gold Pty Ltd				,, -	, , , , ,
P39/5668	14 Mile Well	14 Mile Well	100	200	HA	1/03/2017	28/02/2025
		Gold Pty Ltd					
P39/5671	14 Mile Well	14 Mile Well	100	200	HA	13/03/2017	12/03/2025
		Gold Pty Ltd					
P39/5672	14 Mile Well	14 Mile Well	100	200	HA	19/01/2018	18/01/2026
D20/E672	14 Mile Well	Gold Pty Ltd	100	101	шл	12/02/2017	12/03/2025
P39/5673	14 Mille Mell	14 Mile Well Gold Pty Ltd	100	191	HA	13/03/2017	12/03/2023
P39/5674	14 Mile Well	14 Mile Well	100	200	HA	13/03/2017	12/03/2025
. 50,007	2	Gold Pty Ltd			1	25, 55, 251,	, 55, 2525
P39/5675	14 Mile Well	14 Mile Well	100	152	НА	13/03/2017	12/03/2025
		Gold Pty Ltd	<u> </u>		<u> </u>		
P39/5676	14 Mile Well	14 Mile Well	100	174	HA	19/01/2018	18/01/2026
		Gold Pty Ltd					
P39/5677	14 Mile Well	14 Mile Well	100	173	HA	13/03/2017	12/03/2025
D20/F676	44 841 !!	Gold Pty Ltd	100	402	110	42/22/22	42/02/2027
P39/5678	14 Mile Well	14 Mile Well	100	182	HA	13/03/2017	12/03/2025
		Gold Pty Ltd		1			1



Tenement ID	Project	Applicant	Shares	Current Area	Area Unit	Grant Date	Expiry Date
P39/5679	14 Mile Well	14 Mile Well	100	175	НА	13/03/2017	12/03/2025
		Gold Pty Ltd					
P39/5680	14 Mile Well	14 Mile Well	100	147	HA	19/01/2018	18/01/2026
		Gold Pty Ltd					
P39/5681	14 Mile Well	14 Mile Well	100	153	HA	13/03/2017	12/03/2025
D20 /F C02	4 4 5 4 1 1 1 1 1	Gold Pty Ltd	100	200	1	12/02/2017	12/02/2025
P39/5682	14 Mile Well	14 Mile Well	100	200	HA	13/03/2017	12/03/2025
P39/5683	14 Mile Well	Gold Pty Ltd 14 Mile Well	100	171	HA	19/01/2018	18/01/2026
P39/3003	14 Mile Well	Gold Pty Ltd	100	1/1	ПА	19/01/2016	10/01/2020
P39/5684	14 Mile Well	14 Mile Well	100	174	НА	19/01/2018	18/01/2026
. 33, 300 1	211111111111111111111111111111111111111	Gold Pty Ltd	100		107	13,01,2010	10,01,2020
P39/5685	14 Mile Well	14 Mile Well	100	200	НА	19/01/2018	18/01/2026
		Gold Pty Ltd					
P39/5686	14 Mile Well	14 Mile Well	100	183	НА	19/01/2018	18/01/2026
		Gold Pty Ltd					
P39/5687	14 Mile Well	14 Mile Well	100	200	HA	13/03/2017	12/03/2025
		Gold Pty Ltd					
P39/5688	14 Mile Well	14 Mile Well	100	200	HA	13/03/2017	12/03/2025
P20/FC00	4 4 5 4 1 1 1 1 1	Gold Pty Ltd	100	200	1	12/02/2017	42/22/225
P39/5689	14 Mile Well	14 Mile Well	100	200	HA	13/03/2017	12/03/2025
P39/5690	14 Mile Well	Gold Pty Ltd 14 Mile Well	100	200	HA	13/03/2017	12/03/2025
P39/5090	14 Mile Well	Gold Pty Ltd	100	200	ПА	13/03/201/	12/03/2025
P39/5698	14 Mile Well	14 Mile Well	100	126	НА	14/03/2017	13/03/2025
1 33/3030	14 Wille Well	Gold Pty Ltd	100	120	116	14/03/2017	13/03/2023
P39/5700	14 Mile Well	14 Mile Well	100	190	НА	14/03/2017	13/03/2025
•		Gold Pty Ltd					' '
P39/5701	14 Mile Well	14 Mile Well	100	193	НА	14/03/2017	13/03/2025
		Gold Pty Ltd					
P39/5702	14 Mile Well	14 Mile Well	100	189	HA	14/03/2017	13/03/2025
		Gold Pty Ltd					
P39/5703	14 Mile Well	14 Mile Well	100	196	HA	29/03/2017	28/03/2025
D20/E704	14 04:1- 04/-11	Gold Pty Ltd 14 Mile Well	100	200	110	20/02/2017	20/02/2025
P39/5704	14 Mile Well	Gold Pty Ltd	100	200	HA	29/03/2017	28/03/2025
P39/5705	14 Mile Well	14 Mile Well	100	178	НА	29/03/2017	28/03/2025
133/3/03	14 Wille Well	Gold Pty Ltd	100	170	116	23/03/2017	20/03/2023
P39/5706	14 Mile Well	14 Mile Well	100	200	НА	29/03/2017	28/03/2025
		Gold Pty Ltd					-5, 55, -5-5
P39/5707	14 Mile Well	14 Mile Well	100	200	НА	29/03/2017	28/03/2025
		Gold Pty Ltd					
P39/5708	14 Mile Well	14 Mile Well	100	168	HA	29/03/2017	28/03/2025
		Gold Pty Ltd					
P39/5709	14 Mile Well	14 Mile Well	100	200	HA	29/03/2017	28/03/2025
		Gold Pty Ltd					
P39/5718	14 Mile Well	14 Mile Well	100	199	HA	19/01/2018	18/01/2026
P39/5719	14 Mile Well	Gold Pty Ltd 14 Mile Well	100	152	HA	19/01/2018	18/01/2026
r 33/3/13	14 Mile Mell	Gold Pty Ltd	100	132	l IIA	19/01/2010	10/01/2020
P39/5720	14 Mile Well	14 Mile Well	100	161	НА	19/01/2018	18/01/2026
. 55,5.20	2	Gold Pty Ltd				25, 52, 2515	10,01,2020
P39/5721	14 Mile Well	14 Mile Well	100	198	НА	1/05/2017	30/04/2025
		Gold Pty Ltd					
P39/5722	14 Mile Well	14 Mile Well	100	190	НА	19/01/2018	18/01/2026
		Gold Pty Ltd					
P39/5723	14 Mile Well	14 Mile Well	100	200	НА	19/01/2018	18/01/2026
		Gold Pty Ltd					



Tenement ID	Project	Applicant	Shares	Current Area	Area Unit	Grant Date	Expiry Date
P39/5724	14 Mile Well	14 Mile Well	100	195	HA	19/01/2018	18/01/2026
		Gold Pty Ltd					
P39/5725	14 Mile Well	14 Mile Well	100	198	HA	19/01/2018	18/01/2026
		Gold Pty Ltd					
P39/5726	14 Mile Well	14 Mile Well	100	198	HA	19/01/2018	18/01/2026
D20/5727	4 4 5 4 1 1 1 1 1	Gold Pty Ltd	100	100	1	40/04/2040	10/01/2026
P39/5727	14 Mile Well	14 Mile Well	100	196	HA	19/01/2018	18/01/2026
P39/5728	14 Mile Well	Gold Pty Ltd 14 Mile Well	100	194	HA	19/01/2018	18/01/2026
P39/3/26	14 Mile Well	Gold Pty Ltd	100	194	ПА	19/01/2016	10/01/2020
P39/5729	14 Mile Well	14 Mile Well	100	196	НА	19/01/2018	18/01/2026
1 33/3/23	14 Wille Well	Gold Pty Ltd	100	150	1173	13/01/2010	10/01/2020
P39/5730	14 Mile Well	14 Mile Well	100	169	НА	1/05/2017	30/04/2025
		Gold Pty Ltd				,, -	
P39/5731	14 Mile Well	14 Mile Well	100	200	НА	2/05/2017	1/05/2025
•		Gold Pty Ltd					
P39/5732	14 Mile Well	14 Mile Well	100	197	HA	19/01/2018	18/01/2026
		Gold Pty Ltd					
P39/5733	14 Mile Well	14 Mile Well	100	193	HA	19/01/2018	18/01/2026
		Gold Pty Ltd					
P39/5734	14 Mile Well	14 Mile Well	100	195	HA	19/01/2018	18/01/2026
		Gold Pty Ltd		_			
P39/5735	14 Mile Well	14 Mile Well	100	195	HA	19/01/2018	18/01/2026
D20/E720	4.4.8.41 - 3.4/-11	Gold Pty Ltd	100	77	110	4 /05 /2047	20/04/2025
P39/5738	14 Mile Well	14 Mile Well Gold Pty Ltd	100	77	HA	1/05/2017	30/04/2025
P39/5739	14 Mile Well	14 Mile Well	100	200	HA	1/05/2017	30/04/2025
F 39/3/39	14 Wille Well	Gold Pty Ltd	100	200	l IIA	1/03/201/	30/04/2023
P39/5740	14 Mile Well	14 Mile Well	100	182	НА	1/05/2017	30/04/2025
. 55,57 .5	211111111111111111111111111111111111111	Gold Pty Ltd				2,00,202	30,0 ., 2020
P39/5741	14 Mile Well	14 Mile Well	100	122	НА	22/01/2018	21/01/2026
•		Gold Pty Ltd					
P39/5742	14 Mile Well	14 Mile Well	100	200	HA	22/01/2018	21/01/2026
		Gold Pty Ltd					
P39/5743	14 Mile Well	14 Mile Well	100	200	HA	1/05/2017	30/04/2025
		Gold Pty Ltd					
P39/5744	14 Mile Well	14 Mile Well	100	200	HA	1/05/2017	30/04/2025
D20/5745	4 4 5 4 1 1 1 1 1	Gold Pty Ltd	100	200	11.4	22/04/2010	24 /04 /2026
P39/5745	14 Mile Well	14 Mile Well	100	200	HA	22/01/2018	21/01/2026
P39/5746	14 Mile Well	Gold Pty Ltd 14 Mile Well	100	196	HA	22/01/2018	21/01/2026
F39/3/40	14 Wille Well	Gold Pty Ltd	100	190	IIA	22/01/2018	21/01/2020
P39/5747	14 Mile Well	14 Mile Well	100	175	НА	22/01/2018	21/01/2026
1 33/37 17	211111111111111111111111111111111111111	Gold Pty Ltd	100	1,3	1.7.	22,01,2010	21,01,2020
P39/5748	14 Mile Well	14 Mile Well	100	173	НА	22/01/2018	21/01/2026
•		Gold Pty Ltd					
P39/5749	14 Mile Well	14 Mile Well	100	198	НА	22/01/2018	21/01/2026
		Gold Pty Ltd					
P39/5750	14 Mile Well	14 Mile Well	100	198	HA	22/01/2018	21/01/2026
		Gold Pty Ltd					
P39/5751	14 Mile Well	14 Mile Well	100	198	HA	22/01/2018	21/01/2026
500/		Gold Pty Ltd	105		1	. 10 = 1 = 2	00/01/01
P39/5752	14 Mile Well	14 Mile Well	100	62	HA	1/05/2017	30/04/2025
D20/E7E2	14 N4:1- \4/-!!	Gold Pty Ltd	100	100	110	22/01/2010	21/01/2026
P39/5753	14 Mile Well	14 Mile Well Gold Pty Ltd	100	198	HA	22/01/2018	21/01/2026
P39/5754	14 Mile Well	14 Mile Well	100	182	HA	22/01/2018	21/01/2026
1 39/3/34	T# IAIHE AAGII	Gold Pty Ltd	100	102	''^	22/01/2010	21/01/2020
	1				1		1



Tenement ID	Project	Applicant	Shares	Current Area	Area Unit	Grant Date	Expiry Date
P39/5755	14 Mile Well	14 Mile Well	100	185	НА	1/05/2017	30/04/2025
		Gold Pty Ltd					
P39/5756	14 Mile Well	14 Mile Well	100	200	HA	22/01/2018	21/01/2026
		Gold Pty Ltd					
P39/5757	14 Mile Well	14 Mile Well	100	200	HA	22/01/2018	21/01/2026
500/5550	4 4 4 4 1 1 1 1 1	Gold Pty Ltd	100			1/05/0015	20/01/2025
P39/5758	14 Mile Well	14 Mile Well	100	200	HA	1/05/2017	30/04/2025
D20/E7E0	14 04:1- 04/-11	Gold Pty Ltd	100	200	110	22/01/2010	21/01/2026
P39/5759	14 Mile Well	14 Mile Well Gold Pty Ltd	100	200	HA	22/01/2018	21/01/2026
P39/5760	14 Mile Well	14 Mile Well	100	200	HA	1/05/2017	30/04/2025
F39/3/00	14 Wille Well	Gold Pty Ltd	100	200	I I A	1/03/2017	30/04/2023
P39/5761	14 Mile Well	14 Mile Well	100	200	НА	22/01/2018	21/01/2026
. 33,3701	211111111111111111111111111111111111111	Gold Pty Ltd	100	200	1	22/01/2010	21,01,2020
P39/5763	14 Mile Well	14 Mile Well	100	200	НА	1/05/2017	30/04/2025
,.		Gold Pty Ltd				, , , , ,	, , ,
P39/5765	14 Mile Well	14 Mile Well	100	170	HA	1/05/2017	30/04/2025
		Gold Pty Ltd					
P39/5766	14 Mile Well	14 Mile Well	100	175	HA	1/05/2017	30/04/2025
		Gold Pty Ltd					
P39/5767	14 Mile Well	14 Mile Well	100	195	HA	1/05/2017	30/04/2025
		Gold Pty Ltd					
P39/5768	14 Mile Well	14 Mile Well	100	175	HA	22/01/2018	21/01/2026
		Gold Pty Ltd					
P39/5769	14 Mile Well	14 Mile Well	100	162	HA	22/01/2018	21/01/2026
/		Gold Pty Ltd			1	/ /	
P39/5770	14 Mile Well	14 Mile Well	100	200	HA	22/01/2018	21/01/2026
D20/E774	4.4.8.4:114/-11	Gold Pty Ltd	100	200	1114	22/04/2040	24 /04 /2026
P39/5771	14 Mile Well	14 Mile Well	100	200	HA	22/01/2018	21/01/2026
P39/5772	14 Mile Well	Gold Pty Ltd 14 Mile Well	100	199	HA	22/01/2018	21/01/2026
P39/3/72	14 Mile Well	Gold Pty Ltd	100	199	ПА	22/01/2018	21/01/2020
P39/5773	14 Mile Well	14 Mile Well	100	199	НА	22/01/2018	21/01/2026
1 33/3773	211111111111111111111111111111111111111	Gold Pty Ltd	100	133	1	22/01/2010	21/01/2020
P39/5774	14 Mile Well	14 Mile Well	100	121	НА	1/05/2017	30/04/2025
•		Gold Pty Ltd				, ,	, ,
P39/5775	14 Mile Well	14 Mile Well	100	119	HA	1/05/2017	30/04/2025
		Gold Pty Ltd					
P39/5776	14 Mile Well	14 Mile Well	100	200	HA	1/05/2017	30/04/2025
		Gold Pty Ltd					
P39/5777	14 Mile Well	14 Mile Well	100	200	HA	22/01/2018	21/01/2026
		Gold Pty Ltd					
P39/5778	14 Mile Well	14 Mile Well	100	194	HA	22/01/2018	21/01/2026
		Gold Pty Ltd	100		1	1/05/0015	00/01/000=
P39/5779	14 Mile Well	14 Mile Well	100	121	HA	1/05/2017	30/04/2025
D20/E700	14 Mile Mell	Gold Pty Ltd	100	200	110	22/01/2018	21/01/2026
P39/5780	14 Mile Well	14 Mile Well	100	200	HA	22/01/2018	21/01/2026
P39/5781	14 Mile Well	Gold Pty Ltd 14 Mile Well	100	84	HA	22/01/2018	21/01/2026
. 33,3701	14 IVIIIC VVCII	Gold Pty Ltd	100			22,01,2010	21,01,2020
P39/5782	14 Mile Well	14 Mile Well	100	141	НА	22/01/2018	21/01/2026
, - -		Gold Pty Ltd				, : -,	, , , , , , , , , , , , , , , , , , , ,
P39/5783	14 Mile Well	14 Mile Well	100	155	НА	1/05/2017	30/04/2025
		Gold Pty Ltd			1		
P39/5784	14 Mile Well	14 Mile Well	100	187	HA	22/01/2018	21/01/2026
		Gold Pty Ltd					
P39/5807	14 Mile Well	14 Mile Well	96	200	НА	23/01/2018	22/01/2026
		Gold Pty Ltd					



Tenement ID	Project	Applicant	Shares	Current Area	Area Unit	Grant Date	Expiry Date
P39/5808	14 Mile Well	14 Mile Well	96	189	HA	23/01/2018	22/01/2026
		Gold Pty Ltd					
P39/5810	14 Mile Well	14 Mile Well	96	154	HA	21/08/2017	20/08/2025
		Gold Pty Ltd					
P39/5851	14 Mile Well	14 Mile Well	100	156	HA	3/05/2018	2/05/2026
		Gold Pty Ltd					
P39/5852	14 Mile Well	14 Mile Well	100	199	HA	3/05/2018	2/05/2026
		Gold Pty Ltd					
P39/5896	14 Mile Well	14 Mile Well	100	200	HA	17/09/2018	16/09/2026
		Gold Pty Ltd					
P39/5936	14 Mile Well	14 Mile Well	100	178	HA	30/11/2018	29/11/2026
		Gold Pty Ltd					
P39/5937	14 Mile Well	14 Mile Well	100	180	HA	30/11/2018	29/11/2026
		Gold Pty Ltd					
P39/5938	14 Mile Well	14 Mile Well	100	181	HA	30/11/2018	29/11/2026
		Gold Pty Ltd					
P39/5993	14 Mile Well	14 Mile Well	100	196	HA	10/06/2019	9/06/2027
		Gold Pty Ltd					
P39/5994	14 Mile Well	14 Mile Well	100	199	HA	10/06/2019	9/06/2027
		Gold Pty Ltd					
P39/5995	14 Mile Well	14 Mile Well	100	198	HA	10/06/2019	9/06/2027
		Gold Pty Ltd					
P39/6040	14 Mile Well	14 Mile Well	100	193	HA	10/06/2019	9/06/2027
		Gold Pty Ltd					
P39/6041	14 Mile Well	14 Mile Well	100	184	HA	10/06/2019	9/06/2027
		Gold Pty Ltd					
P39/6061	14 Mile Well	14 Mile Well	100	200	НА	2/07/2019	1/07/2027
		Gold Pty Ltd					
P39/6062	14 Mile Well	14 Mile Well	100	200	НА	2/07/2019	1/07/2027
		Gold Pty Ltd					
P39/6063	14 Mile Well	14 Mile Well	100	200	НА	2/07/2019	1/07/2027
		Gold Pty Ltd					
P39/6064	14 Mile Well	14 Mile Well	100	200	HA	2/07/2019	1/07/2027
		Gold Pty Ltd					
P39/6065	14 Mile Well	14 Mile Well	100	196	HA	2/07/2019	1/07/2027
		Gold Pty Ltd					
P39/6066	14 Mile Well	14 Mile Well	100	200	HA	2/07/2019	1/07/2027
		Gold Pty Ltd					
P39/6067	14 Mile Well	14 Mile Well	100	200	HA	2/07/2019	1/07/2027
		Gold Pty Ltd					
P39/6109	14 Mile Well	14 Mile Well	96	197	HA	17/02/2020	16/02/2024 -
		Gold Pty Ltd					Extension
P39/6110	14 Mile Well	14 Mile Well	96	183	HA	17/02/2020	16/02/2024 -
		Gold Pty Ltd					Extension
P39/6111	14 Mile Well	14 Mile Well	96	189	HA	17/02/2020	16/02/2024 -
		Gold Pty Ltd					Extension
P39/6112	14 Mile Well	14 Mile Well	96	129	HA	17/02/2020	16/02/2024 -
		Gold Pty Ltd					Extension
P39/6113	14 Mile Well	14 Mile Well	100	165	HA	9/08/2019	8/08/2027
		Gold Pty Ltd					
P39/6114	14 Mile Well	14 Mile Well	100	87	HA	9/08/2019	8/08/2027
		Gold Pty Ltd					
P39/6115	14 Mile Well	14 Mile Well	100	200	НА	9/08/2019	8/08/2027
		Gold Pty Ltd					
P39/6118	14 Mile Well	14 Mile Well	100	147	НА	19/02/2020	18/02/2024
•		Gold Pty Ltd					Extension
P39/6120	14 Mile Well	14 Mile Well	100	197	НА	5/05/2020	4/05/2024
,		Gold Pty Ltd					Extension
	-i						



Tenement ID	Project	Applicant	Shares	Current Area	Area Unit	Grant Date	Expiry Date
P39/6128	14 Mile Well	14 Mile Well Gold Pty Ltd	100	146	НА	14/04/2020	13/04/2028
P39/6129	14 Mile Well	14 Mile Well Gold Pty Ltd	100	56	НА	14/04/2020	13/04/2028
P39/6150	14 Mile Well	14 Mile Well Gold Pty Ltd	100	200	НА	12/11/2020	11/11/2024
P39/6165	14 Mile Well	14 Mile Well Gold Pty Ltd	100	164	НА	11/11/2020	10/11/2024
P39/6166	14 Mile Well	14 Mile Well Gold Pty Ltd	100	193	НА	11/11/2020	10/11/2024
P39/6186	14 Mile Well	14 Mile Well Gold Pty Ltd	100	80	НА	28/04/2021	27/04/2025
P39/6212	14 Mile Well	14 Mile Well Gold Pty Ltd	100	188	НА	25/08/2021	24/08/2025
P39/6221	14 Mile Well	14 Mile Well Gold Pty Ltd	100	188	НА	25/08/2021	24/08/2025
P39/6237	14 Mile Well	14 Mile Well Gold Pty Ltd	100	57	НА	8/12/2021	7/12/2025
P39/6248	14 Mile Well	14 Mile Well Gold Pty Ltd	100	8	НА	27/10/2021	26/10/2025
P39/6264	14 Mile Well	14 Mile Well Gold Pty Ltd	100	10	НА	18/03/2022	17/03/2026
P39/6265	14 Mile Well	14 Mile Well Gold Pty Ltd	100	1	НА	18/03/2022	17/03/2026
P39/6286	14 Mile Well	14 Mile Well Gold Pty Ltd	100	198	НА	10/06/2022	9/06/2026
P39/6296	14 Mile Well	14 Mile Well Gold Pty Ltd	100	3	НА	23/08/2022	22/08/2026
P39/6373	14 Mile Well	14 Mile Well Gold Pty Ltd	100	1	НА	5/05/2023	4/05/2027
P39/6378	14 Mile Well	14 Mile Well Gold Pty Ltd	100	187	НА	11/07/2023	10/07/2027
P39/6379	14 Mile Well	14 Mile Well Gold Pty Ltd	100	182	НА	16/08/2023	15/08/2027
P39/6380	14 Mile Well	14 Mile Well Gold Pty Ltd	100	197	НА	16/08/2023	15/08/2027
P39/6381	14 Mile Well	14 Mile Well Gold Pty Ltd	100	161	НА	16/08/2023	15/08/2027
P39/6382	14 Mile Well	14 Mile Well Gold Pty Ltd	100	196	НА	16/08/2023	15/08/2027
P39/6401	14 Mile Well	14 Mile Well Gold Pty Ltd	100	101	НА	5/09/2023	4/09/2027

- 1. HA: Hectares; SB: sub-blocks
- 2. Mining lease application. Underlying prospecting licences will remain active until a decision has been made on the grant (or refusal) of the relevant mining lease applications.

Appendix 5B

Mining exploration entity or oil and gas exploration entity quarterly cash flow report

Name of entity

-	
Iceni Gold Limited	
ABN	Quarter ended ("current quarter")
98 639 626 949	30 June 2024

Consolidated statement of cash flows		Current quarter \$A'000	Year to date (12 months) \$A'000
1.	Cash flows from operating activities		
1.1	Receipts from customers	-	156
1.2	Payments for		
	(a) exploration & evaluation	-	-
	(b) development	-	-
	(c) production	-	-
	(d) staff costs	(30)	(128)
	(e) administration and corporate costs	(196)	(892)
1.3	Dividends received (see note 3)	-	-
1.4	Interest received	5	10
1.5	Interest and other costs of finance paid	(6)	(39)
1.6	Income taxes paid	-	-
1.7	Government grants and tax incentives	-	-
1.8	Other (provide details if material)	-	-
1.9	Net cash from / (used in) operating activities	(227)	(893)

2.	Ca	sh flows from investing activities		
2.1	Pay	yments to acquire or for:		
	(a)	entities	-	-
	(b)	tenements	(26)	(58)
	(c)	property, plant and equipment	(13)	(13)
	(d)	exploration & evaluation	(574)	(2,435)
	(e)	investments	-	-
	(f)	other non-current assets	-	-

ASX Listing Rules Appendix 5B (17/07/20)

Consolidated statement of cash flows		Current quarter \$A'000	Year to date (12 months) \$A'000
2.2	Proceeds from the disposal of:		
	(a) entities	-	-
	(b) tenements	-	-
	(c) property, plant and equipment	1,806	2,366
	(d) investments	-	-
	(e) other non-current assets	-	-
2.3	Cash flows from loans to other entities	-	-
2.4	Dividends received (see note 3)	-	-
2.5	Other (provide details if material)	-	-
2.6	Net cash from / (used in) investing activities	1,193	(140)

3.	Cash flows from financing activities		
3.1	Proceeds from issues of equity securities (excluding convertible debt securities)	1,698	4,203
3.2	Proceeds from issue of convertible debt securities	-	-
3.3	Proceeds from exercise of options	-	-
3.4	Transaction costs related to issues of equity securities or convertible debt securities	(150)	(309)
3.5	Proceeds from borrowings		
3.6	Repayment of borrowings	(146)	(576)
3.7	Transaction costs related to loans and borrowings	-	-
3.8	Dividends paid	-	-
3.9	Other (provide details if material)	-	-
3.10	Net cash from / (used in) financing activities	1,402	3,318

4.	Net increase / (decrease) in cash and cash equivalents for the period		
4.1	Cash and cash equivalents at beginning of period	928	1,011
4.2	Net cash from / (used in) operating activities (item 1.9 above)	(227)	(893)
4.3	Net cash from / (used in) investing activities (item 2.6 above)	1,193	(140)
4.4	Net cash from / (used in) financing activities (item 3.10 above)	1,402	3,318

ASX Listing Rules Appendix 5B (17/07/20) + See chapter 19 of the ASX Listing Rules for defined terms.

Con	solidated statement of cash flows	Current quarter \$A'000	Year to date (12 months) \$A'000
4.5	Effect of movement in exchange rates on cash held	-	-
4.6	Cash and cash equivalents at end of period	3,296	3,296

5.	Reconciliation of cash and cash equivalents at the end of the quarter (as shown in the consolidated statement of cash flows) to the related items in the accounts	Current quarter \$A'000	Previous quarter \$A'000
5.1	Bank balances	443	83
5.2	Call deposits	2,853	845
5.3	Bank overdrafts	-	-
5.4	Other (provide details)	-	-
5.5	Cash and cash equivalents at end of quarter (should equal item 4.6 above)	3,296	928

6.	Payments to related parties of the entity and their associates	Current quarter \$A'000
6.1	Aggregate amount of payments to related parties and their associates included in item 1	68
6.2	Aggregate amount of payments to related parties and their associates included in item 2	69
Amounts are for Directors' fees, payroll, administrative services and office rent		

7.	Financing facilities Note: the term "facility' includes all forms of financing arrangements available to the entity. Add notes as necessary for an understanding of the sources of finance available to the entity.	Total facility amount at quarter end \$A'000	Amount drawn at quarter end \$A'000
7.1	Loan facilities	1,000	247
7.2	Credit standby arrangements	-	-
7.3	Other (please specify)	-	-
7.4	Total financing facilities	1,000	247
7.5	Unused financing facilities available at qu	arter end	753

7.6 Include in the box below a description of each facility above, including the lender, interest rate, maturity date and whether it is secured or unsecured. If any additional financing facilities have been entered into or are proposed to be entered into after quarter end, include a note providing details of those facilities as well.

A finance facility of \$1.0 million is held with Toyota Australia and relates to equipment financing at various terms and rates. Terms range up to 36 months and interest rates range from 2.8% - 5.34%. The facility is secured by the equipment purchased under the various equipment finance agreements and a further company guarantee in favour of Toyota Finance from 100% owned subsidiary 14 Mile Well Gold Pty Ltd. In addition, Iceni Gold Limited has provided a bank guarantee to Toyota Finance for \$150,000.

8.	Estimated cash available for future operating activities	\$A'000
8.1	Net cash from / (used in) operating activities (item 1.9)	(227)
8.2	(Payments for exploration & evaluation classified as investing activities) (item 2.1(d))	(574)
8.3	Total relevant outgoings (item 8.1 + item 8.2)	(801)
8.4	Cash and cash equivalents at quarter end (item 4.6)	3,296
8.5	Unused finance facilities available at quarter end (item 7.5)	753
8.6	Total available funding (item 8.4 + item 8.5)	4,049
8.7	Estimated quarters of funding available (item 8.6 divided by item 8.3)	5.05

Note: if the entity has reported positive relevant outgoings (ie a net cash inflow) in item 8.3, answer item 8.7 as "N/A". Otherwise, a figure for the estimated quarters of funding available must be included in item 8.7.

8.8 If item 8.7 is less than 2 quarters, please provide answers to the following questions:

8.8.1 Does the entity expect that it will continue to have the current level of net operating cash flows for the time being and, if not, why not?

Answer: N/A

8.8.2 Has the entity taken any steps, or does it propose to take any steps, to raise further cash to fund its operations and, if so, what are those steps and how likely does it believe that they will be successful?

Answer: N/A

8.8.3 Does the entity expect to be able to continue its operations and to meet its business objectives and, if so, on what basis?

Answer: N/A

Note: where item 8.7 is less than 2 quarters, all of questions 8.8.1, 8.8.2 and 8.8.3 above must be answered.

Compliance statement

- This statement has been prepared in accordance with accounting standards and policies which comply with Listing Rule 19.11A.
- 2 This statement gives a true and fair view of the matters disclosed.

Date: 31 July 2024

Authorised by: The Board of Directors

Notes

- 1. This quarterly cash flow report and the accompanying activity report provide a basis for informing the market about the entity's activities for the past quarter, how they have been financed and the effect this has had on its cash position. An entity that wishes to disclose additional information over and above the minimum required under the Listing Rules is encouraged to do so.
- If this quarterly cash flow report has been prepared in accordance with Australian Accounting Standards, the definitions in, and provisions of, AASB 6: Exploration for and Evaluation of Mineral Resources and AASB 107: Statement of Cash Flows apply to this report. If this quarterly cash flow report has been prepared in accordance with other accounting standards agreed by ASX pursuant to Listing Rule 19.11A, the corresponding equivalent standards apply to this report.
- 3. Dividends received may be classified either as cash flows from operating activities or cash flows from investing activities, depending on the accounting policy of the entity.
- 4. If this report has been authorised for release to the market by your board of directors, you can insert here: "By the board". If it has been authorised for release to the market by a committee of your board of directors, you can insert here: "By the [name of board committee eg Audit and Risk Committee]". If it has been authorised for release to the market by a disclosure committee, you can insert here: "By the Disclosure Committee".
- 5. If this report has been authorised for release to the market by your board of directors and you wish to hold yourself out as complying with recommendation 4.2 of the ASX Corporate Governance Council's *Corporate Governance Principles and Recommendations*, the board should have received a declaration from its CEO and CFO that, in their opinion, the financial records of the entity have been properly maintained, that this report complies with the appropriate accounting standards and gives a true and fair view of the cash flows of the entity, and that their opinion has been formed on the basis of a sound system of risk management and internal control which is operating effectively.